


PRIMARY RECORD		HRI #		
		Trinomial NRHP Status C	ode	
Other Listings Review Code	Reviewer		Da	te
Page 108 of 277 *F	Resource Name or #: (Assigned	d by Recorder) 418	KENOAK DE	R
P1. Other Identifier:				
P2. Location: Not for Publication				
and (P2b and P2c or P2d. Attach a location map	as necessary.)			
*b. USGS 7.5' Quad	Date T	; R;	1/4 of	1/4 of Sec ; E
c. Address 418 KENOAK DR		City: River	side	Zip
d. UTM (Give more than one fr large and/or linear re	source Zone	mE/	n	nN
e. Other Locational Data: Contributin	ıg			
ell as a small wrought-iron balco xisted. Additional features inc. ighly decorative faux roof suppo oof and wood siding.	lude twelve-over-one do	uble-hung wind	ows, mult	ti-pane casement windows
			(view	v, date, accession #)
				Date Constructed: 1909 Age and Sources: Image: Historic Prehistoric Image: Both Owner and Address:
			*P7.	Age and Sources: 🕱 Historic Prehistoric Doth Owner and Address:
			* P7.	Age and Sources: X Historic Prehistoric Both Owner and Address:
			* P7.	Age and Sources: 🕱 Historic Prehistoric Doth Owner and Address:
			*P7. Pomo *P8: *P9.	Age and Sources: X Historic Prehistoric Both Owner and Address:
P11. Report Citation: (Cite survey report and of	her sources, or enter "none.")		*P7. Pomo *P8: *P9.	Age and Sources: X Historic Prehistoric Both Owner and Address: ona CA Recorded by: (name, affiliation, and Date Recorded:). Survey Type: (Describe)
Attachments: NONE Location Ma	np 🔄 Sketch Map 📄 Cor Record 📄 Linear Reature F	ntinuation Sheet [Record] Milling	* P7. Poma * P8: * P9. * P10 Othe	Age and Sources: Historic Prehistoric Both Owner and Address: Cona CA Recorded by: (name, affiliation, and Date Recorded: Survey Type: (Describe) er Activity







「「「「「「」」

MANN

